Original Research

Journal Home page : www.jeb.co.in * E-mail : editor@jeb.co.in Journal of Environmental Biology





JEB ISSN: 0254-8704 (Print) ISSN: 2394-0379 (Online)

CODEN: JEBIDP

DOI: http://doi.org/10.22438/jeb/38/5(SI)/GM-31

Assessment of hydrogeoecological features of the Yesil River Basin



Authors Info

Z.A. Amirzhanovna¹, K.M. Zhanaleyeva¹, B.Z. Galimzhanovich¹, K.T. Saparov¹, E. H. Mendybayev² and E. Atasoy³*

¹Department of Geography, Faculty of Natural Sciences, L.N.Gumilyov Eurasian National University, Astana, 010000, Kazakhstan

²Department of Ecology, Faculty of Natural Science, K.Zhubanova Aktobe Regional State University, Aktobe, 120505Kazakhstan

³Department of Primary Education and Social Sciences, Faculty of Education, Uludag University, Bursa, 16059, Turkey

*Corresponding Author Email : eatasoy@uludag.edu.tr

Key words Hydrochemical features, Kazakhstan, Yesil River Basin

Publication Info

Paper received : 16.10.2016 Revised received : 20.06.2017 Accepted : 27.06.2017

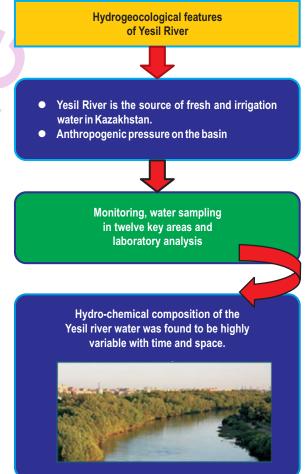
Abstract

Aim: The aim of the present study was to examine the hydrochemical composition and geoecological features and to assess the level and nature of anthropogenic pollution in the Yesil river basin.

Methodology: Field studies are an integral part of observation and analysis of landscape components. Sample analysis of chemical composition of the Yesil river basin water was conducted in July-August 2016 to ascertain the current state of geo-environmental pollution of the basin water.

Results: Reduction of river water causes sharp deterioration in the sanitary condition of river. Great harm is caused by pollution by industrial, agricultural, municipal and domestic sewage. However, there is an increased content of SO_4^{-2} , NO_3^{-1} and NO_2^{-1} , Fe and total salinity of water.

Interpretation: Systematic analysis of water quality in the Yesil indicates that the river copes with pollution mainly by the self-cleaning processes. Comparative analysis of qualitative and quantitative indicators of the Yesil river basin water surface indicates the presence of some of their relationship. The solution to the problem of stabilization and improvement of the ecological state of the Yesil river basin geosystems, under intensive anthropogenic impact, requires maximum consideration of the specific nature condition and the analysis of key factors and processes that affect its condition.



Introduction

The hydrological regime of many water bodies has significantly changed over the past decades. Water in rivers and lakes has become polluted with heavy metals, petroleum products, pesticides and other pollutants (Arora *et al.*, 2016). Yesil river is an important water resource for the northern economic region of Kazakhstan, a source of fresh water and a source for irrigation. Yesil river basin geosystem is also subject to significant human impact, due to the agricultural and industrial activities. Growth and development of Kazakhstan's capital Astana have caused an increase of man-induced impact on the territory of Akmola region (Romanova and Tursunov, 2015). The development of the industrial and agricultural sectors, municipal sphere in the region is accompanied by water pollution by sewage and land runoff from the water-collecting area of reservoirs (Burlibayeva, 2013; Nor and Fitisova, 2014; Yermolaeva, 2015).

Materials and Methods

Study area: Yesil river in Kazakhstan and Russia is a left tributary of the Irtysh river. The average annual flow of the river is about 2,5 km³, water consumption is 76,0 m³ s⁻¹. It originates from the springs in the Niaz mountains (northern outskirts of Kazakh upland). The total length of the river from its source to the mouth is 2451 km, the catchment area is 155,000 km², the average slope is 0,21% (Dzhanaleyeva, 2010).

Field survey and sampling: The main research task was to select key areas within the basin, which reflect the state of geosystems in key background areas and located in the zone of human impact. Twelve key areas were identified considering the types of environmental management and using the results of satellite imagery of high spatial resolution Landsat 5 TM obtained in 2012. Both traditional methods (key areas, landscape profiling, mapping, comparative geographical) and satellite imagery interpretation were used.

Field studies were conducted in July-August 2016 to ascertain the current state of geo-environmental pollution of the basin in the following areas: North Kazakhstan region: Dolmatovsky, Petropavlovsky, Yavlensky, Sergeyevsky and Novoishimsky. Akmola region: Vyacheslavsky, Promyshlennyi, Atbasarsky, Derzhavinsky, Esilsky, Aidabolsky and Karaganda region: Centralnyi. The key areas were selected in the territories of concentration of agricultural and industrial production.

Results and Discussion

Field studies aimed at estimating of hydro-chemical composition of water, and the study of ecological and physicalgeographical landscape condition of key areas were carried out in July-August 2016. In compiling of hydro-chemical analysis of the region scientific works of Kasimov (1988), Panin and Panina (2008), Sayet (1990), Gvozdetsky, (1978) were used. Further studies are planned for the period from 2017 to 2019. An expected dependence of chemical elements on the state of the hydrological regime of water and season was gradually established during the course of the study. One of the problems of the Yesil river is the reduction of the river flow in summer, when the water level is lowered so that the parts of the river bottom in shallow sections are exposed. Physical and geographical description of the landscape of the key areas where water samples were taken for hydro-chemical analysis is given in Table 1 (Medeu, 2010; Mendybayev *et al.*, 2015; URL 1; Zhakupov *et al.*, 2015).

Water sample analyzes were carried out in special accredited laboratories in Astana and Petropavlovsk. Taking in consideration the results of performed work the hydro-chemical composition of Yesil river water was analyzed (Table2).

On the basis of major ion content in Yesilbasin water salinity in 2016, the following conclusions can be drawn: the composition of the total salinity(dry residue) varies throughout the length of the river (Fig.1). The largest amount of dry residue according to the results of field studies was found in the area of Astana in the town Promyshlenyi – 1523,64 mg dm³, and the lowest amount in the key area of Yavlensky. The highest salinity was concentrated in the upper and middle reaches of the river Yesil, it reduced in the lower reaches and increased rapidly in Dolmatovsky key area.

The turbidity of river changed gradually. High level turbidity was registered in Derzhavinsk- 5.74. pH ranged from 7.5 to 8.14. The maximum amount of bicarbonate ions was registered in Atbasar key area and was 298 mg dm³. The highest Cl⁻ and SO₄⁻² content was registered in Promyshlenny– 402.32 and 407.9 mg dm³ (Fig.2). The NO₃⁻ and NO₂⁻ content generally corresponded with the overall performance standards of MPC surface water bodies. The largest amount of suspended substances, Ca²⁺ and Mg²⁺ was registered in Derzhavin, sky and Atbasarsky key area.

In Akmola region, the salinity of Yesil river during spring filling reached 300-400 mg Γ^1 , with hardness of 3-4 mg-Eq. (moderately hard). The ionic composition of water was characterized by predominance of three anions - Cl⁻, SO₄² and Ca²⁺ and Na⁺among cations. In summer salinity reached 600-1000 mg Γ^1 and increased in winter to 1,5 g kg⁻¹⁰.

The Yesil river water temperature ranged from 0.2°C to 16.8°C; the average pH value was 7.31; the concentration of dissolved oxygen in the water was 10.78 mg dm⁻³; BOD₅-1.96 mg dm⁻³. Excess of MPC alignments were recorded in terms of heavy metal groups (Cu- 3,6 MPC), nutrients (Fe total, 2,1 MPC), major ions (SO⁴-1,5 MPC, Na-1,3 MPC). The water quality of the Yesil river according to the newsletter "On the state of the environment «Kazhydromet» RSE estimated as of a moderate level of pollution as for the Republic of Kazakhstan"(Anonymous 1; Dostay, 2012), (Table 3).

Hydrogeoecological features of Yesil River Basin

Table 1 : Description of key sections of Yesil river basin

Name	Location
Yesilsky 51°59'24"N.lat. 66°24'20"E.long.	3 km from the Yesil city to the northeast. The left bank of the river Kyzylsu. Hillocky area with shrub, oat grass and red feather grass vegetation on dark-chestnut alkali soils.
Atbasarsky 51°49'46"N. lat. 68°23'29" E.long.	2.5 km to the northwest of Atbasar city. The right bank of the Zhabai river. Denudation plain with mixed herbs and red feather grass vegetation on black soil southern carbonate and meadow-black soils.
Derzhavinsky 51°07'13"N.lat. 66°19'49"E.long.	2 km to the northeast of Derzhavinsk city. The left bank of the Yesil river. Hillocky area with shrub, oat grass and red feather grass vegetation on dark-chestnut alkali soil.
Aidabolsky 52°41'46"N.lat. 68°59'45"E.long.	0.2 km to the southwest of village Aydabul. Denudation plain with mixed herbs and red feather grass vegetation, birch groves on ordinary normal black and underdeveloped soils.
Novoishymsky 53°12'55"N.lat. 66°50'54"E.long.	2.5 km from the village Novoishimsky. The left bank of the Yesilriver. Lake-alluvial plain with lake basins, mixed herbs and red feather grass vegetation with birch groves on ordinary black soils.
Yavlensky 54°21'40"N.lat. 77°72'68"E.long.	2 km from the village Yavlenka to the northwest. The right bank of the Yesilriver. Lake-alluvial plain with mixed herbs and red feather grass vegetation on southern normal black soils, meadow-black and alkali soil.
Sergeyevsky 53°52'48"N.lat. 67°24'57" E.long.	3 km from the village Sergeyevka to the southwest. The right bank of the Yesilriver. Lake-alluvial plain with mixed herbs and red feather grass vegetation on southern normal black soils, meadow-black and alkali soil.
Dolmatovsky 55°19'01"N.lat. 69°27'20"E.long.	1,5 km from the village to the west. The right bank of the Yesil river. Lake-alluvial plain with birch and aspen forests in combination with mixed herbs vegetation, grain meadow plants on gray forest soils, ordinary black soils, meadow-black soils
Petropavlovsky 54°54'19"N.lat. 69°74'79"E.long.	1.6 km from Naberezhnaya Str. to the northeast. The right bank of the Yesilriver. Lake-alluvial plain with mixed herbs and red feather grass vegetationonordinaryand meadow-blacksoils.
Vyacheslavsky 51°00'21"N.lat. 72° 04'05"E.long.	1.5 km to the northeast of village Vyacheslavka. Diluvial-proluvial plain with shrub,oat grass and red feather grass vegetation on carbonate black soils.
Centralnyi 50°38'28"N.lat. 72°50'58"E.long.	8 km from the source of river. The left bank of the Yesil river. The left bank of the Ishim Reservoir to the southwest. Hillocky area with shrub, sheep grass, fescue grass and red feather grass vegetation on southern carbonate black soils and dark-chestnut alkali soil.
Promyshlenyi 51°38'45"N.lat. 71°68'94"E.long.	7 km to the northwest of village Aleksandrovka. Diluvial-proluvial plain with shrub, oat grass and redfeather grass vegetation on carbonate black soils.
mg dm ⁻³	
1600	
1600	

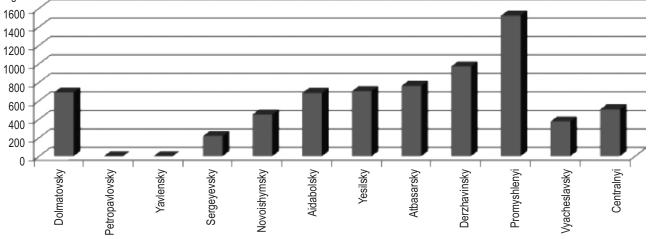


Fig. 1 : Total salinity (mg dm⁻³) of substances on the key areas of Yesil river in 2016

Table 2: Major ion content and water salinity in the Yesil river basin in 2016	ion content a	nd water salin.	ity in the \	(esil river basi	n in 2016									
Key sections	Total salinity (dry residue, mg dm ^³)	Turbidity ue,	Hd	Total hardnes, mg- equivalent	Hydro carbonate (mg dm³)	CI ⁻ (mg dm ³)	SO₄ ^{2.} (mg dm³)	NO ₂ (mg dm ⁻³)	NO [°] (mg dm ^³)	NH₄ ⁺ (mgdm ⁻ⁱ)	Ca ²⁺ (mg dm ⁻³)	Mg² ⁺ (mg dm ⁻³)	Na⁺and K⁺ (mg dm³)	Suspended substance
Dolmatovsky Petropavlovsky Yavlensky Sergeyevsky Novoishymsky Aidabolsky Yesilsky Derzhavinsky Atbasarsky Promyshlenyi Vyacheslavsky Centralnyi	691.69 0.29 0.057 2.19.9 4.53 686.6 706.16 974.06 764.09 1523.64 378.75 510.26	1.5 1.6 1.6 1.2 2.74 5.74 3.86 0.65 3.76 3.76 3.76	8.07 7.95 8.14 8.11 7.5 7.59 7.97 8.07 7.63 7.63 7.63	5.1 5.4 6.8 6.8 6.8 5.75 10 10.25 10.25 10.25	24 18 288 298.9 213.5 213.5 152.5 152.5	161 140 126 133 240 106 192.6 228.98 134.82 402.3 64.2 107	162.5 80 75 102.5 77 102.5 77 56.97 162.74 135.08 407.90 57.19 81.26	0.08 0.42 0.44 0.29 0.009 0.03 <0.03 <0.03 <0.03 <0.03 <0.003 <0.003	0.011 0.44 0.047 0.057 0.057 0.4 0.4 0.1 <0.1 <0.1 <0.1 <0.1	0.01 0.005 0.0044 0.0042 0.03 <0.05 <0.05 <0.05 <0.05 <0.05	58.12 58.12 50.1 44.09 0 40.08 110.22 100.2 100.2 100.2	26.75 25.54 27.9 29.18 30.48 54.72 56.7 56.7 69.3 69.3	165.5 105.0 95.2 112 0 110 118.5 333.0 43.5 0 0	0.13 0.11 0.11 0.15 0.15 0.20 19.36 12.86 0.24 1.06 0.24 3.76
Maximum/ Minimum permissible concentration. mg dm ³ MPC of water body/MPC of water body used for fishery		5.6	6 · · ·	0.7	calculated	<350.0	<500.0	₩	<45	Q	30-140	20-85		<0.25
Note - The research samples were provided by the Branch of RSE REU "National Center of Expertise" of the Committee on consumer rights protection of the Ministry of National Economy of Kazakhstan in the North Kazakhstan region Branch of RSE and on PVC "National Center of Examination" of the Committee on Consumer Protection of the Ministry of National Economy of the Republicof Kazakhstan in Astana	arch samples hstan region	s were provide I Branch of RS	d by the E E and on	Branch of RSE PVC "Nation	: REU "Nationé al Center of Ex	al Center of E ‹amination" o	expertise" of the commit	le Committee tee on Consu	e on consume imer Protectic	r rights protec on of the Minis	tion of the Mir try of Nations	istry of Natio	nal Economy (fthe Republice	of Kazakhstan in of Kazakhstan in

1118

Journal of Environmental Biology, Special issue, September 2017

Z.A. Amirzhanovna et al.

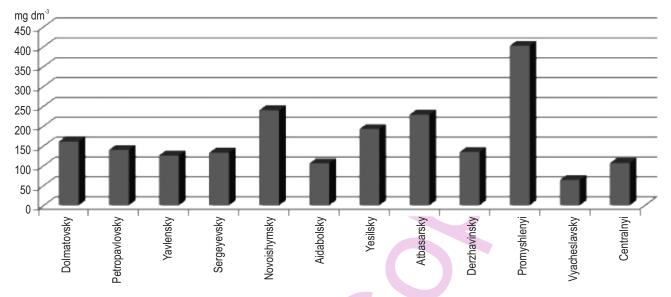


Fig. 2 : Chloride ion content (mg dm³) in the water of the key sections of the Yesil river in 2016

Source of water	A comprehensive water pollution index (CWPI) Pollutant content in the 1st half of 2016 and a class of water quality								
Yesil (NKR)	1-st half of 2015 10.0 (permissibly clear) 1.46 (permissibly clear) 1.92 (moderate level of pollution)	Water quality indicators 10.78 (permissibly clear) 1.96 (permissibly clear) 2.37 (moderate level of pollution)	Water quality indicators Dissolved oxygen BOD ₆ Major ions	The average concentration. mg dm ⁻³ 10.78 1.96					
	ponduony		SO₄ Na Biogenic substances	145 157.3					
	4		Fe Heavy metals	0.21					
			Cu	0.0036					
Yesil(Akmolinskaya)	7.64 (permissibly clear)	9.80 (permissibly clear)	Dissolved oxygen	9.80					
	1.74 (permissibly clear) 3.05 (moderate level of pollution)	1.57 (permissibly clear) 2.46 (moderate level of pollution)	BOD₅ Major ions	1.57					
		h	SO₄ Heavy metals	170					
			Cu	0.0017					
			Ìn	0.044					
			Zn	0.036					

Table 3: Surface water quality state according to the hydro-chemical indicate	rs (L	JRL	1)
---	-------	-----	----

The predominance of snow feeding of the river Yesil determines a sharp decrease of water in spring during a brief and intense spring flood. According to long-term data, water salinity at this time water 130-400 mg l⁻ with predominance in the ionic composition of bicarbonate ions and Ca (Dostay, 2012).

In the middle reaches of the river, water was characterized by the predominance of Cl in all seasons. Often, such composition is observed in the freshet. Change in the

chemical composition of middle reaches of the river is determined by strong growth in this section of the catchment area (different in chemical composition) from 7.4 km² in Astana to 118 km² in Petropavlovsk, and an increase in the water content of the river from 0.34 to 2.11 km² due to a confluence of many tributaries. At low water, in connection with the transition to groundwater feeding, its salinity increased sharply and reached 600-700 mg l⁻¹ and in winter to 2900 mg l⁻¹ (Dostay, 2012; Dostay, 2013), respectively.

Point	lonic co	lonic composition (mg dm ³)					Salinity (mg dm ⁻³)		
	Ca	Mg	Na+K	HCO	SO	CI	min	max	annual average
Astana	80,0	30,3	129,0	232	133	179	130	1750	756
Petropavlovsk	68,8	31,0	142,0	233	143	174	158	2900	792

Table 4: Changes in salinity (mg dm³) and ionic composition of Yesil river along the length (annual average)

Water salinity at the top, despite of significant differences in water content of the river and the composition of the water of inflows in these areas, is characterized by close in number and the average annual sum of the main ions for a number of years in the head of the river was 757 mg I^1 , and in the middle it reached to 792 mg I^1 (Table 4) (Dostay, 2013).

Thus, the chemical composition of Yesil river water was highly variable with time and space. In general, the Yesil river tributaries have a similar chemical composition. They are characterized by large amplitude of variation of salinity within a year from 150 mg l^{-1} to 3-4 g l^{-1} , and by changing the ionic composition from hydrocarbonate-sodium, calcium to chloridesodium. The waters of numerous tributaries, along with other climatic factors have a significant influence on the formation of hydro-chemical regime of the Yesil river. Within-year variability in the concentration of ions in the water is connected with the water regime of the river. The lower limits of salinity and concentration of major ions is observed in the upper reaches of the river in April and in the middle reaches in May. The relative content of individual ions during the course of the year was not constant; therefore there was a change in the functional relation between salinity and individual ions. With 200-500 mg l¹ salinity, predominance of HCO₃ and Ca²⁺ ions was observed and with 500 mg l⁻¹ salinity and more, the domination of Cl and Na^{\dagger} and K⁺ was recorded.

References

- Anonymous: Newsletter of the Republic of Kazakhstan state of the environment in the 1st half of 2016 /Ministry of Environmental Protection of the Republic of Kazakhstan, Astana (2016).
- Arora, T., A. Mishra, G. Matta, A.K. Chopra, A. Kumar., D.R. Khanna and V. Kumar: Pollution lad assessment and potential environmental risks of composite industrial effluents discharged from SIIDCUL Integrated Insdustrial Estate, Haridwar (Uttarakhand), India. J. Env. Biol., 38, 205-216 (2017).

- Burlibayeva, D.M., A.T. Tleukulov, C. Opp and I. Kirvel: Changes in hydro-chemical regime characteristics of transboundary Ishim river. Słupskie Prace Geograficzne, 10, 5-20 (2013).
- Dostay, Z.D.: Water resources of Kazakhstan: Assessment, prediction and control. In: Natural Water Bodies of Kazakhstan: Resources, Regime, Quality and Forecast, Almaty (2012).
- Dostay, Z.D.: Water resources of Kazakhstan: Assessment, prediction and control. In: Resources of Rivers Flow of Kazakhstan (2013).
- Dzhanaleyeva, G.M.: Physical geography of the Republic of Kazakhstan. - Astana: L.N. Gumilyov Eurasian National University, Arcas (2010).
- Gvozdetsky, N.A.: Landscape map of the Kazakh SSR, Almaty (1978).
- Kasimov, N.S.: Geochemistry of the steppe and desert landscapes. Moscow State University (1988).
- Mendybayev, E.H., G, Atayeva, Z.Z. Berdenov and E. Atasoy: Geochemical researches of region soil with technogenic influence in terms of Borlinsky region, West Kazakhstan. Oxid Commun., **38**, 1933-1941 (2015).
- Medeu, A.R.: The National Atlas of the Republic of Kazakhstan, Almaty (2010).
- Nor, P.Y. and M.S. Fitisova: The Assessment of the Ecological State of the Ishim River Basin. *Yong Scient.*, **5**, 183-185 (2015).
- Panin, M.S. and M. I. Panina: Hydrochemistry of underground waters of Semipalatinsk Priirtyshye of the Republic of Kazakhstan. The 5th International scientific-practicalconference 'Heavy metals and radionuclides in the environment. Semey (Kazakhstan); Proceedings, pp. 413-416 (2008).
- Romanova, S.M. and E.A. Tursunov: Surface waters quality in Kazakhstan and issues of International of Water Allocation. Almaty (2015).
- Sayet, Y.Y.: Geochemistry of the Environment, Nedra (1990).
- Yermolaeva, N.I.: Zooplankton and water quality of the Ishim river in northern Kazakhstan. Arid. Ecosystems, 5, 176–187 (2015).
- Zhakupov, A.A., K. Saparov and E. Atasoy: Fundamentals of recreationgeographic assessment for tourism development. *Oxid Commun.*, **38**, 871 (2015).
- URL 1: Kazhydromet the Republic of Kazakhstan, in the section «Environmental Monitoring» http://www/kazhydromet.kz.